

FreshMiners and AG - GPS



Golf Range Finder

Collaboration.

Turns ideas into products.

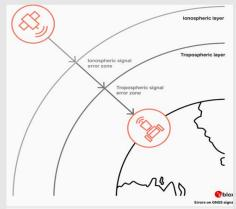
GEO-PULSE navigation device 10x more accurate than GPS, providing 0.1m absolute positioning.

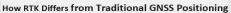
A real game changer!



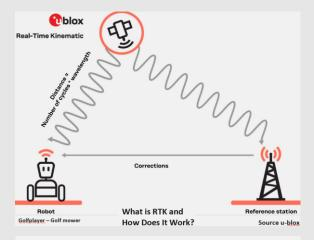
Real-Time Kinematic (RTK)

and GNSS corrections Achieve centimeter-level positioning accuracy with RTK technology and GNSS/GPS correction services





Standard GNSS positioning provides accuracy within meters, which is insufficient for these applications. Real-Time Kinematic (RTK) and Network RTK (NRTK) correction services offer centimeter-level precision.



In all GNSS positioning solutions, the position is computed based on the distance between the receiver and GNSS satellites. This distance is calculated by multiplying the speed of light times the time it takes for a signal to reach a GNSS receiver.

The Golf Range Finders use - GEODNET:

World's Largest Decentralized Network for Precise Positioning 15 000 base stations, covering (2025) EU and the US. Australia and other countries under construction.

Connect today via BlueTooth to Golf Watches.

Next phase - new product: Golf Watches with 10 cm accuracy based on GEODNET and our patented system.

GEO-PULSE offers SDK (Software Development Kit)

Inside GNSS article; here Video; here Datasheet: GEOPULSE

Link to u-blox, complete describtion:

Real-Time Kinematic (RTK) and GNSS corrections | u-blox



Accuracy: ± 2cm: TarantulaX,

Use coupon code: "fairway10" and get €10,-

discount, link: <u>TarantulaX – FreshMiners</u>



App **GEO-PULSE**

0,1m accuracy Bluetooth



USB powered < 1 Watt.

GEO-PULSE

GNSS antenna & RTK receiver. Dual-band GNSS receiver, Bluetooth & Wi-Fi connectivity. 10 cm accuracy when RTK

fixed. Free iOS & Android app; easy to connect to GEODNET RTK.

Integrated sensor fusion and IMU provide reliable tracking in challenging environments.

Golf course accurate mapping.

Golf Cart installation



Installation: Download free app and connect to USB power supply.

Golf Trolley installation



Connect to: Power bank in golf bag pocket.

Carry Bag system will be tested.

Order:

Golf system*, €250,- + VAT and freight cost.


Order & more information: bjorn.roness@ag-gps.net

* Inclusive mounting system and Power Bank.




Granted Patents:









| Region/ | Patent Status | Patent Number |
|----------------|---------------|--------------------|
| United States | Granted | US 11,555,929 B2 |
| Norway | Granted | 345335 |
| Australia | Granted | 20170623 |
| European Union | Granted | EP3610293 |
| Canada | Pending* | App. no. 3,055,718 |

^{*=} Canada Patent Office puplished a notice of allowance to grant patent



Investment Rationale

- 66 million golf players total world-wide.
- 36 000 golf courses total world-wide.
- Global market size Range Finders:

2023: 150 m€.

2032: forecast, 260 m€.

- AG-GPS are well positioned to capture market share.
- AG-GPS seeks financing of € 50,000 for the product ready for marketing.

Existing Golf Range Finders:

Garmin Approach
Z82 Laser

€ 670,-



Bushnell
Pro X3+ Laser
€ 670,-





Investors welcome!

More information available.

Please contact:

Bjørn Roness, CEO & patent owner

bjorn.roness@ag-gps.net

+47 410 43 884

www.ag-gps.net

Hålandvegen 19 – 4260 Torvastad, Norway VAT number: 920795188 © 2017-2025 AG-GPS AS All rights reserved